## Scientific Earthquake Studies Advisory Committee (SESAC)

#### **Members**

Ralph Archuleta, Chair, Professor, University of California, Santa Barbara Jeffery Freymueller, Professor, University of Alaska, Fairbanks John Parrish, State Geologist, California Geological Survey Christine Powell, Professor, University of Memphis Ellen Rathje, Professor, University of Texas, Austin Garry Rogers, Senior Researcher, Geological Survey of Canada David Simpson, President, IRIS Consortium Terry Tullis, Professor Emeritus, Brown University and Chair of the National Earthquake Prediction Evaluation Committee (NEPEC)

#### Izmit Earthquake Damage in Duzce What Star rating?



# Scientific Earthquake Studies Advisory Committee (SESAC)

- Induced Seismicity
- Earthquake Early Warning and Earthquake Operational Forecasting
- Seismic Hazard Maps

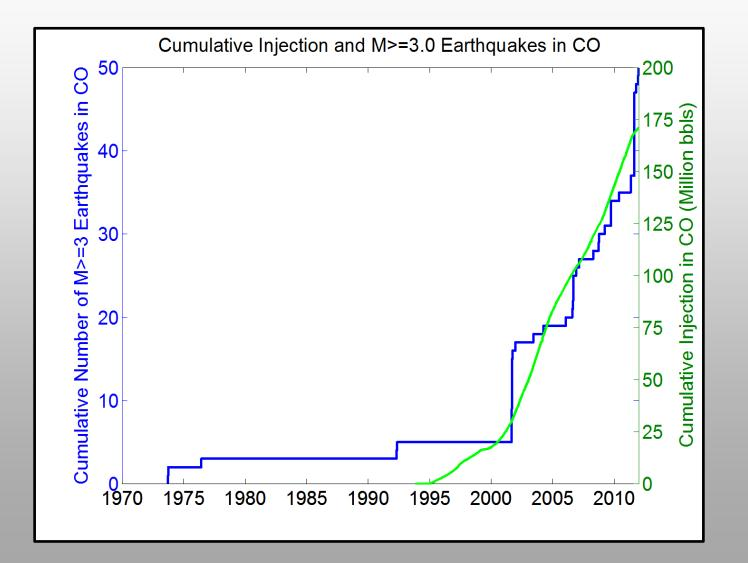
# Tectonic or Induced? Some Recent Earthquakes of Concern

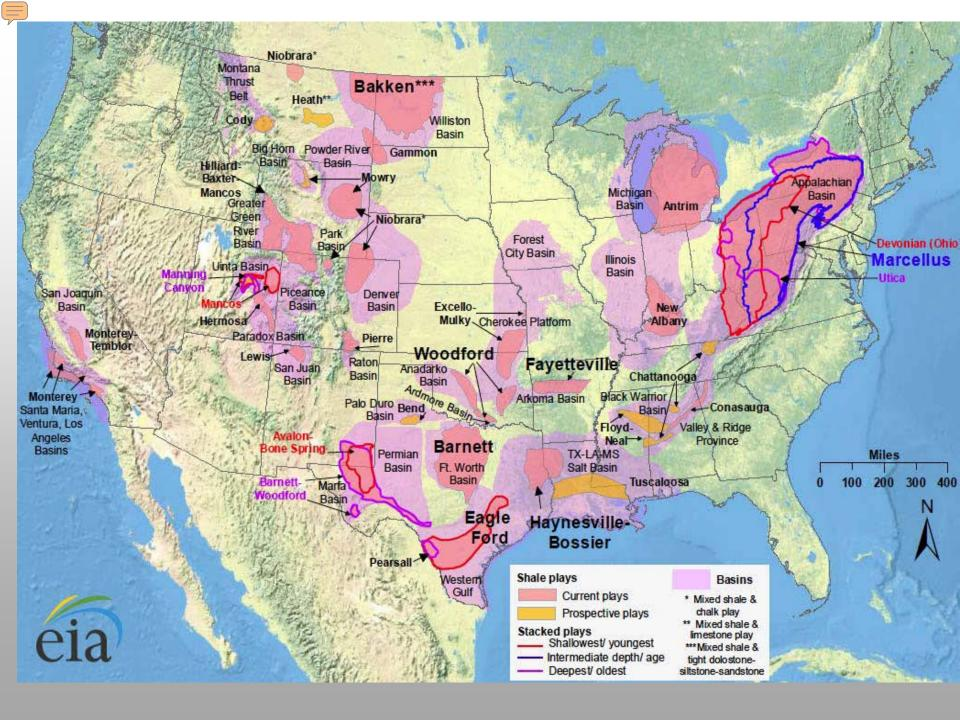
Date Lo	<u>cation</u>	<u>M<sub>w</sub></u>	
8/23/2011	Mineral, VA	5 8	
11/6/2011	Prague, OK	5.6	
8/26/2012	Brawley, CA	5.5	
8/23/2011	Trinidad, CO	5.3	
10/20/2011	Fashing, TX	4.8	
5/17/2012	Timpson, TX	4.8	
2/27/2011	Guy, AR	4.7	
9/11/2011	Cogdell, TX	4.3	
12/31/2011	Youngstown,	ОН	4.0
5/19/2011	Horn River Ba	asin, BC	3.6
6/24/2012	Cleburne, TX	3.5	

#### Fracking boom gains momentum, USAToday, Nov. 20, 2012

" 'Fracking is happening and it's not going to stop, so we have to take the high road of good regulation and taxes so communities are better off, not worse off, after it's done,' says Ted Boettner, executive director of the liberal West Virginia Center on Budget and Policy."

## Number of Earthquakes vs Injection Volume

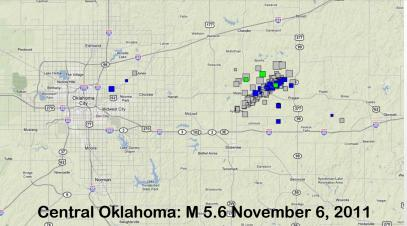


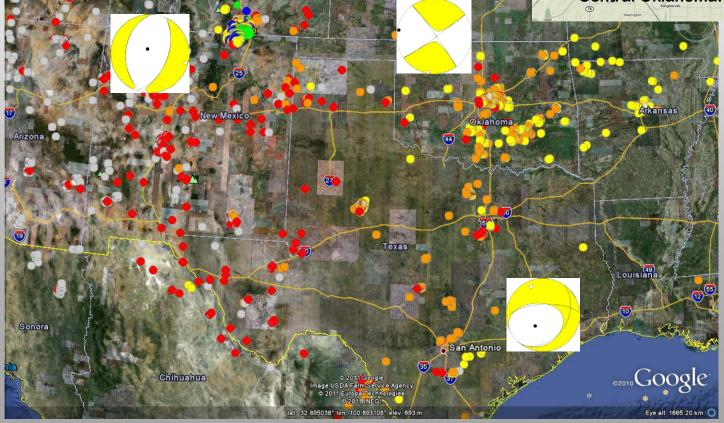


## **Recent Earthquakes in the Midcontinent**

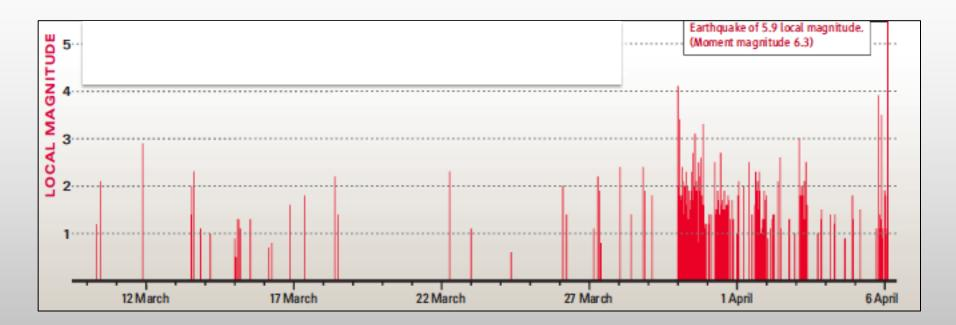


- Fashing, TX 10/20/2011 Mw 4.8
- Prague, OK 11/06/2011 Mw 5.6

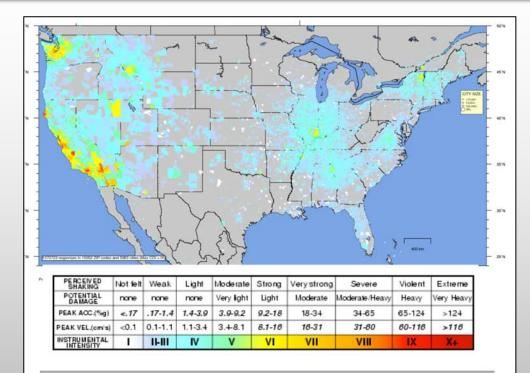




## Earthquake Early Warning (EEW) and Earthquake Operational Forecasting



### **Seismic Hazard Maps**



 Viewest hazard

"Did You Feel It" distribution of intensities 1999-2009

## 1996 USGS Hazard map for PGA, 10% in 50 years