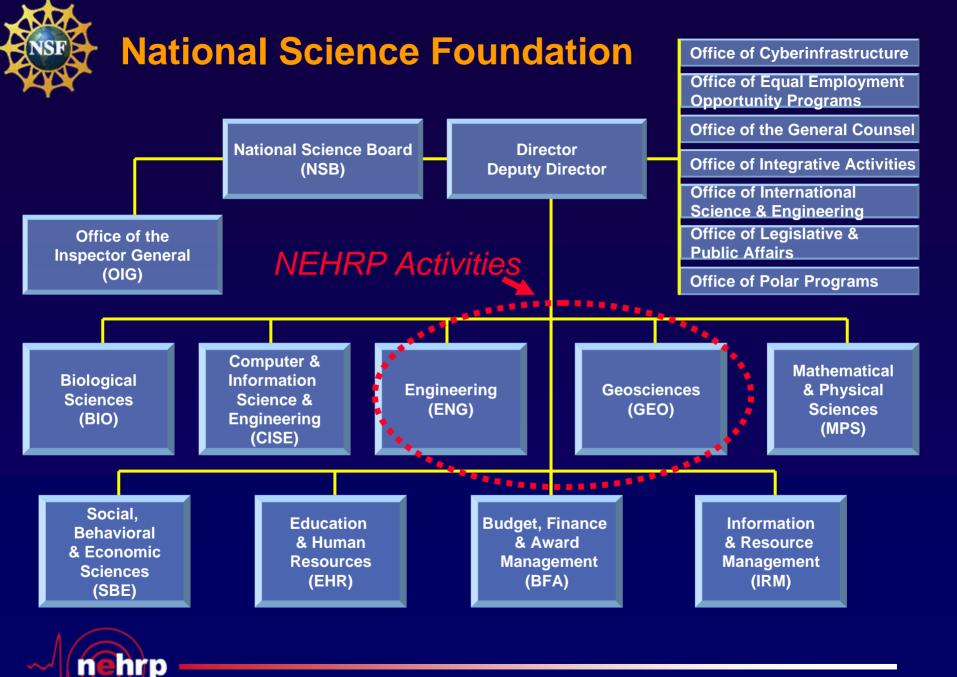


National Science Foundation Role in the <u>National Ear</u>thquake Hazards Reduction Program

Presentation to the NEHRP Advisory Committee on Earthquake Hazard Reduction May 10, 2007

Joy M. Pauschke, Ph.D., P.E. Program Director Directorate for Engineering jpauschk@nsf.gov Eva Zanzerkia, Ph.D. Program Director Directorate for Geosciences ezanzerk@nsf.gov







NEHRP Activities funded by NSF

- Directorate for Geosciences
 - Incorporated Research Institutions for Seismology
 - Southern California Earthquake Center
 - Fundamental Research on Earthquakes
 - EarthScope (Related non-NEHRP activity)
- Directorate for Engineering
 - Earthquake Engineering Research Centers
 - Learning from Earthquakes Program
 - National Hazards Research Center
 - Unsolicited Fundamental Research on Earthquake Engineering and Social Science and Public Policy Aspects of Disasters
 - George E. Brown, Jr. Network for Earthquake Engineering Simulation

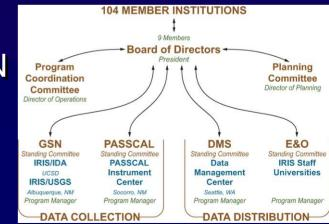




Incorporated Research Institutions for Seismology (IRIS)

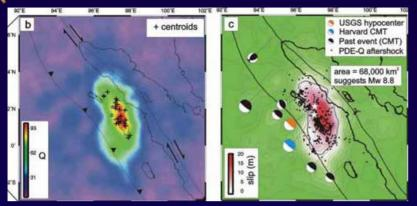
(NEHRP Program Activities: Understanding Earthquakes and Their Effects and NEHRP Facilities)

- NSF-funded university research consortium that explores the Earth's interior through collection and distribution of seismographic data
 - PASSCAL seismic sensors, data acquisition, telemetry and power systems for earth science research
 - DMS 8 nodes that coordinate data flow from GSN, PASSCAL & other sources.
 - E&O enables access to and use of seismological data and research for educational purposes
- Partners with USGS to operate GSN
- NSF provides approximately 30% of GSN support through an award to IRIS
- http://www.iris.edu

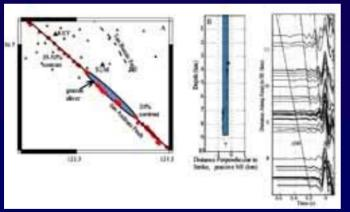




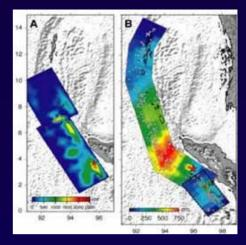
Examples of IRIS Activities



K. Walker, M. Ishii, P. Shearer and P. Earle (USGS) Rapid Imaging of Large Earthquake Rupture Zones with P-waves: Application to the 28 March 2005 Sumatra Mw 8.7 Earthquake suggests bilateral rupture



J. McGuire and Y. Ben-Zion, Imaging the Fine Structure of the San Andreas Fault at seismogenic depths using an archived PASSCAL dataset



C. J. Ammon, C. Ji, H. K. Thio, D. Robinson, S. Ni, V. Hjorleifsdottir, H. Kanamori, T. Lay, S. Das, D. Helmberger, G. Ichinose, J. Polet and D. Wald, Rupture process of the 2004 Sumatra-Andaman earthquake



M. W. Hamburger, G. L. Pavlis, L. W. Braile, T. Owens, J. Lahr (USGS), The U.S. Educational Seismology Network: promoting the use of seismographs and seismic data for science education



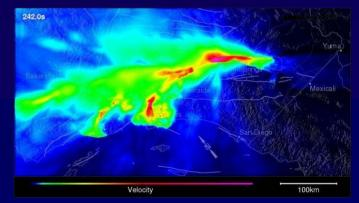
Southern California Earthquake Center

(NEHRP Program Activity: Understanding Earthquakes and Their Effects)

- "Collaboratory" co-funded by NSF and USGS
 - Tripartite mission:
 - Gather data on earthquakes in Southern California
 - Integrate information into a comprehensive, physics-based understanding of earthquake phenomena
 - Communicate to the community at large knowledge for reducing earthquake risk
 - 2005-2006: Community Fault, Velocity, and Block Models developed
 - Renewed for 5 years starting February 2007 (SCEC III)

Community Modeling Environment

- Cyberinfrastructure collaboration between SCEC member institutions and the San Diego Supercomputer Center, Information Science Institute, and CMU
- Physics-based PSHA for better estimates of strong ground motion and earthquake forecasts
- http://epicenter.usc.edu/cmeportal/index.html



TeraShake simulations of M7.7 earthquake on southern SAF (Image: Kim Olsen (SDSU), Geoffrey Ely (UCSD))





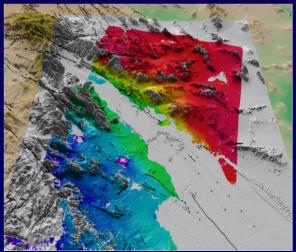
Fundamental Research on Earthquakes

(NEHRP Program Activity: Understanding Earthquakes and Their Effects)

- GEO/EAR programs fund fundamental earthquake-related science through general program solicitations
 - Geophysics, Tectonics, Continental Dynamics, Instrumentation and Facilities
- Individual research projects
 - Southern San Andreas Fault deformation from satellite data, Fialko (awarded 2004)
 - Fault zone modeling to understand earthquake dynamics, Rice (awarded 2005)
- Fundamental research is conducted and facilitated by centers such as SCEC, IRIS, UNAVCO, CIG, GEON and others.



Landsat satellite image of the Salton Sea, Coachella Valley and the San Andreas Fault in California (Fialko, UCSD)



Satellite radar images are used to infer slippage on the Southern San Andreas Fault system (Fialko, UCSD)





Related Non-NEHRP Activities

earthscope



- A multipurpose array of instruments and observatories to advance understanding of the structure, evolution and dynamics of the North American continent
 - San Andreas Fault Observatory at Depth (SAFOD)
 - Plate Boundary Observatory geodetic component
 - USARRAY- short-term, intermediate-term and permanent seismograph installation
- Installation conducted in partnership with USGS
- 3.1 km San Andreas Fault borehole
- 852 permanent GPS stations
- 103 borehole strainmeters
- 5 laser strainmeters
- 39 Permanent seismic stations

- 400 transportable seismic stations occupying 2000 sites
- 27 magneto-telluric systems
- 100 campaign GPS stations
- 2400 campaign seismic stations





Related Non-NEHRP Activities

earthscope



EarthScope has already:

- Captured eruptive sequences at Mt. St. Helens and Augustine
- Captured ETS events in Cascadia (seismic, GPS, and strainmeter)
- Drilled across San Andreas Fault
- Begun determining Earth structure from "noise"

🗯 Drilling into the San Andreas Fault

- **O**GPS Stations
- Borehole Strainmeters
- Iong-baseline Laser Strainmeters
- △ Transportable Seismic Stations
- APermanent Seismic Stations

NSF Earthquake Engineering Research Centers (FY 1998 – FY 2007)

(NEHRP Program Activity: Understanding Earthquakes and Their Effects)

- Mid-America Earthquake (MAE) Center
 - Lead: University of Illinois, Urbana-Champaign
 - Focus: Earthquakes and their effects in Mid-America
 - http://mae.ce.uiuc.edu
- MCEER Earthquake Engineering to Extreme Events
 - Lead: SUNY Buffalo
 - Focus: Critical infrastructure, hospitals, response & recovery
 - http://mceer.buffalo.edu
- Pacific Earthquake Engineering Research (PEER) Center
 - Lead: University of California, Berkeley
 - Focus: Performance-based earthquake engineering
 - http://peer.berkeley.edu





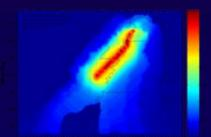
MAE Center Selected Research Accomplishments

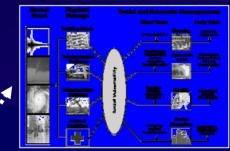
- Traffic Flow Models for Impact Assessment
- NMSZ source models and attenuation Experimental (deep hole explosions) attenuation
- DEEPSOIL: State-of-the-Art Site Response Analysis
- Uniform Reliability Fragility Relationships (85% of US bridges and 90% of US buildings)
- Hazard-Independent Social-Economic Impact Models
- MAEviz: Web-based open-source modular risk assessment




(Graphics courtesy of A. Elnashai, University of Illinois, Urbana-Champaign)

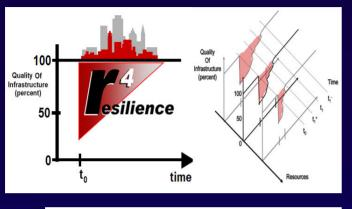


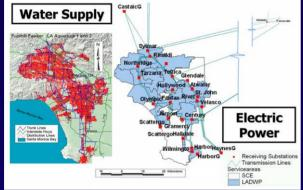




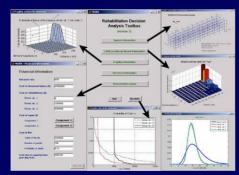


MCEER Selected Research Accomplishments





(Graphics courtesy of M. Bruneau, SUNY Buffalo)



Community seismic resilience (4R's):

- Robustness
- Redundancy
- Rapidity
- Resourcefulness

Lifeline facilities

LADWP Decision Support System – interactions between electric power and water distribution systems and heavily damaged network modeling

Acute care facilities

- Base isolation
- Passive Dampers
- Decision-Support Tools
- Nonstructural systems



MCEER Selected Research Accomplishments

Impacts on Rapidity: Multi-tiered Damage Assessment Methodology using Remote Sensing

TIER 1. Regional

Change detection using moderateresolution imagery provides a "quick look" regional damage assessment

TIER 2. Neighborhood

Detailed analysis of high-resolution imagery determines the level of damage within affected communities


<u>TIER 3. Per-building</u> Results support the prioritization and coordination of field-based activities – e.g. response and recovery, and field reconnaissance



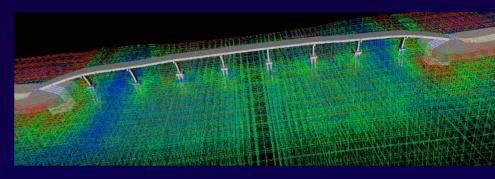
(Graphics courtesy of M. Bruneau, SUNY Buffalo)



PEER Selected Research Accomplishments



Collaborative research with SCEC and earth sciences for ground motion characterization



Advanced simulation and visualization for PBEE

Products include

- Loss estimation methodologies for structures
- Open System for Earthquake Engineering Simulation (OpenSees)
- Structural performance database for reinforced concrete columns
- BiSpec Linear and nonlinear spectra of earthquake records
- Next Generation Attenuation
- PEER strong motion database

(Graphics courtesy of J. Moehle, University of California, Berkeley)





Tri-Center Collaborations Selected Research Accomplishments

Lifelines, Nonstructural Systems, and Loss Modeling

- Transportation systems REDARS and MAEviz
- Electric power systems
- Social Science, Economics, Public Policy & Urban Planning
 - Natural Hazards Review, "Deciding What's Safe," May 2004
 - FEMA-funded "Promoting Seismic Safety Guidance for Advocates"







Tri-Center Collaborations Selected Education Accomplishments

- Tri-Center REU Program
- Tri-Center Student Leadership Council
- Tri-Center Student Field Missions
 - 2006 New Zealand
 - > 2005 Greece
 - > 2004 Japan
 - > 2003 Italy
 - > 2002 Taiwan
- Tri-Center Student Seminars
- Tri-Center Teaching Modules





Photos from http://mceer.buffalo.edu





Learning from Earthquakes Program Earthquake Engineering Research Institute (Recent NSF Awards CMMI-0131895 & 0650182) (NEHRP Program Activity: Understanding Earthquakes and Their Effects)

- Purpose: Post-earthquake field investigations
- Since 1973, over 180 investigations
- USGS Circular 1242 NEHRP Post-Earthquake Investigations
- Recent Reconnaissance Reports
 - Sumatra, Indonesia 26 December 2004
 - Niigata, Japan 23 October 2004
 - Bam, Southeastern Iran 26 December 2003
 - San Simeon, CA, USA 22 December 2003
 - M 6.8 Northern Algeria 21 May 2003
 - More information: http://www.eeri.org/lfe.html



Natural Hazards Center University of Colorado, Boulder (NSF Award CMMI-0408499)



(NEHRP Program Activity: Understanding Earthquakes and Their Effects)

- Purpose: To advance and communicate knowledge on hazard mitigation and disaster preparedness, response, and recovery
- Co-funding: NSF, USGS, FEMA, and other federal agencies
- Publications include
 - Natural Hazards Observer (bimonthly)
 - Disaster Research (biweekly e-newsletter)
 - Natural Hazards Review Journal (joint w/ASCE)
- Quick response program and reports (post-disaster studies)
- Annual Workshop: July 8-11, 2007
- More information: http://www.colorado.edu/hazards/





Fundamental Research ENG/CMMI Unsolicited Proposals Examples of Recent Awards (NEHRP Program Activity: Understanding Earthquakes and Their Effects)

- Structural Systems and Hazard Mitigation of Structures
 - Sensitivity analysis of concrete gravity dams subjected to non-uniform seismic excitations
 - Performance-based seismic design of concentrically braced steel frame members

GeoEnvironmental Engineering and GeoHazards Mitigation

- Liquefaction resistance of aged soils
- PBEE using paleoseismic techniques
- Landslide generated tsunamis
- Infrastructure Management and Hazard Response
 - Investment planning for regional natural disaster mitigation
 - Measuring cross-community disaster preparedness and resiliency: theoretical and practical application development





George E. Brown, Jr. Network for Earthquake Engineering Simulation (NEES)

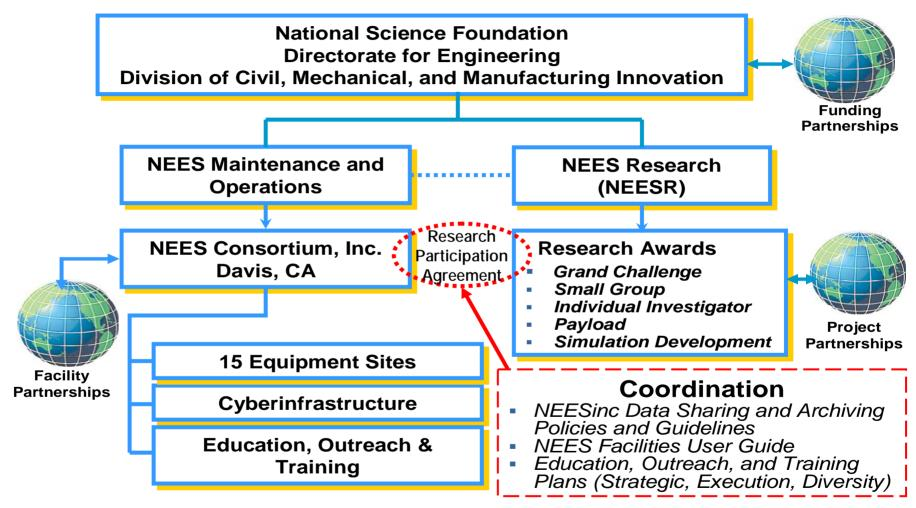
Fast Hybrid Testing Laboratory

University of Colorado, Boulder Tsunami Wave Basin Multi-Axial Subassemblage Testing System Oregon State University University of Minnesota, Twin Cities Geotechnical Centrifuge Modular Simulation Laboratory University of California, Davis Iniversity of Illinois, Urbana-Champaign Dual (Relocatable) Shake Tables & High Performance Actuators Reconfigurable Reaction Wall University at Buffalo, University of California, Berkeley State University of New York Shared Use Geotechnical Centrifuge Three Biaxial Shake Tables Rensselaer Polytechnic Infrastructure University of Nevada, Reno NEES Consortium, Inc. Headquarters etituta Lifeline Testing Facility Permanently Instrumented Field Sites University of California, Santa Barbara Cornell University Field-Testing Equipment Itidirectional Testing Facility University of California, Los Angeles Lehigh University Large Uniaxial Outdoor Field-Testing Equipmen Shake Table University of Texas, Austin Iniversity of California, San Diego



George E. Brown, Jr. Network for Earthquake Engineering Simulation (NEES)

(NEHRP Program Activities: Understanding Earthquakes and Their Effects and NEHRP Facilities)







Japan's Earth-Defense (E-Defense) Shake Table National Research Institute for Earth Science and Disaster Prevention (NIED)

Hyogo Earthquake Engineering Research Center Miki, Hyogo Prefecture, Japan (Kobe, Japan) http://www.bosai.go.jp/hyogo/ehyogo/







Full-scale earthquake simulation test on reinforced concrete building structure using E-Defense on January 2006. The test was part of five-year national research project - DaiDaiToku. The specimen was a 6-story wallframe structure, 2 by 3 bays. NSF has agreement w/MEXT and NEESinc has agreement w/NIED for joint utilization of NEES and E-Defense facilities.



NEES Activities Map https://central.nees.org/activities/

Activities >

NEESactivities

Equipment Site Activity Map



NEESactivities provides information about research at Earthquake Engineering sites. From this website, you can explore experiment lists and view live video feeds. To begin, select an equipment site on the map.


Upcoming Experiments

NEESWood (Phase 4)	Aug 28, 2006 at 10:00 am EST	(Buffalo)
In Situ Determination of Soil Modul	Sep 1, 2006 at 08:00 am CST	(UTexas)
State and Properties of Recently Li	Sep 1, 2006 at 08:00 am CST	(UTexas)
Seismic Risk Mitigation for Port Sy:	Sep 1, 2006 at 08:00 am CST	(UTexas)

NEES Equipment Site List


Field Experiments/Monitoring





Large Scale Laboratories





Tsunami Wave Basins

Oregon State University



UCSD NEES Outdoor Shake Table 7-Story Test Structure – Industry-Funded Consortium



Platen 12.20 m x 7.6 m Max stroke 1.5 m Max velocity 1.8 m/sec Laminar soil box Two adjacent soil pits



7-story reinforced concrete building test at UCSD NEES outdoor shake table showed that a structural wall with half the amount of reinforcing steel required by most building codes, but with more optimal layout, can better resist seismic loads. (Test funded by industry consortium) (Photo courtesy of Jose Restrepo, UCSD)





NSF NEESR Project CMMI-0529903 "NEESWood" (Lead: Colorado State University)



Dual 6DOF Shake Tables at SUNY Buffalo NEES Site

e hrp

Full-scale test of a residential structure November 2006



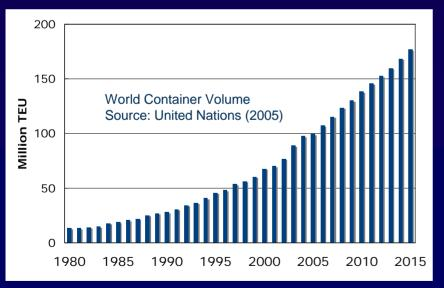
Photo courtesy of the NEESwood project web site: http://www.engr.colostate.edu/NEESWood/



NEESR GC: Seismic Risk Mitigation of Ports Lead: Georgia Tech

(NSF Awards CMMI-0530478 & NEES Operations CMMI-0402490)

Seaports are a critical national asset in this era of global trade, which is projected to grow at annual rates exceeding 6%





Earthquakes pose a threat to many large U.S. ports with potentially devastating consequences

(Graphics provided by G. Rix, Georgia Tech)

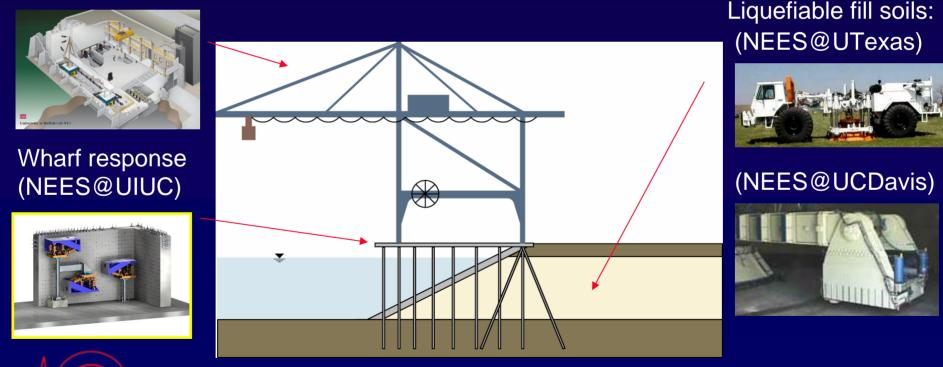




NEESR GC: Seismic Risk Mitigation of Ports

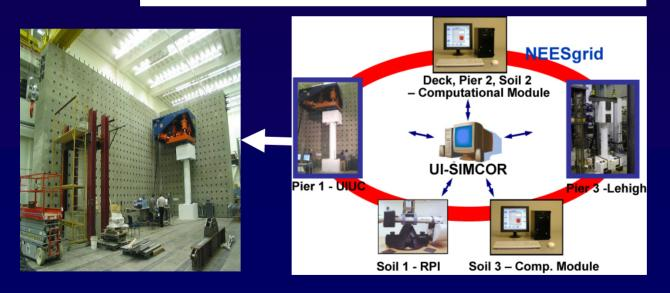
Goal: Design, retrofit, and remediation strategies using experimental and numerical simulations to mitigate damage to vulnerable port infrastructure

Container crane response (NEES@Buffalo)



• NEES Distributed Bridge Testing - UIUC, RPI, and Lehigh

Substructuring



Distributed Hybrid Simulation Test

(Graphics courtesy of A. Elnashai, UIUC)

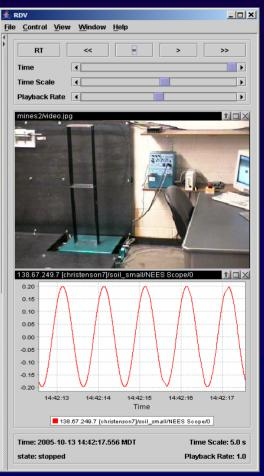




NEES Education – Instructional Shake Tables Lead: Washington University (NSF Award DUE-0618605)

"Deployment and Integration of Instructional Shake Tables Using the NEES Cyberinfrastructure"





(Photos courtesy of Xiuyu Gao, Washington University)





NEES REU Program NEES Consortium, Inc. (NSF Award CMMI-0552992)

Research Experience for Undergraduates



Applicants Sought for Research Experiences for Undergraduates Program This is not your typical Science and Engineering REU...

Are you ready for a dynamic new experience this summer? Are you interested in changing the world around you? Do earthquakes and tsunamis excite you? Spend the summer studying these things and more while joining cohorts around the country. Experiences may include participating at the NEESit site in San Diego, California. All students will join their cohorts at the NEES Annual Meeting in Washington, D.C., and at the Young Researchers Symposium in Bend, Oregon at the Sunriver Resort. Other REU students from the three big earthquake centers: MAE, MCEER, and PEER will join you in Bend, Oregon.

2006 NEES REU Program

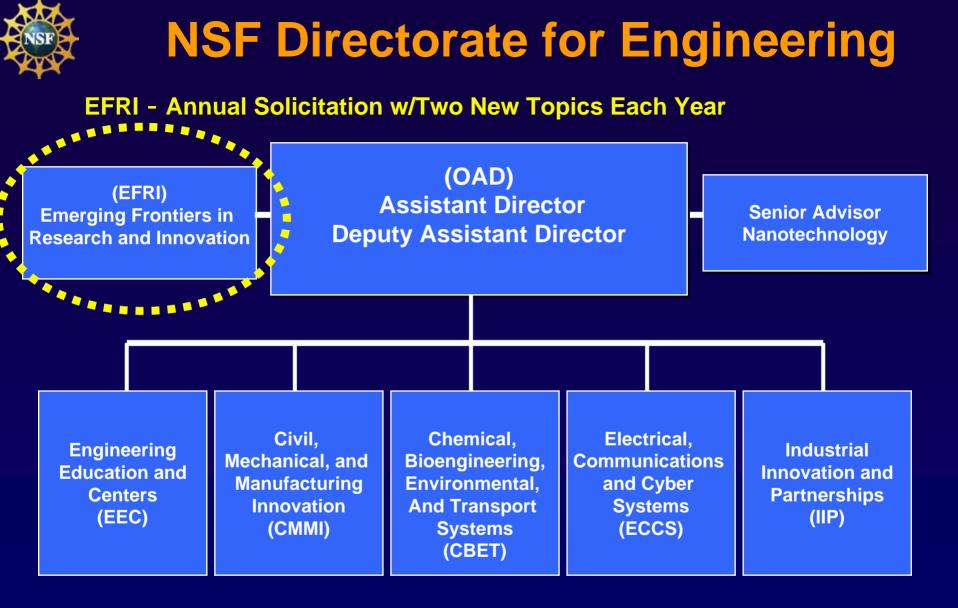
Junior and Senior level undergraduate students are invited to explore new directions in earthquake studies through this National Science Foundation sponsored REU program. Students from universities and four-year colleges will spend ten weeks in the summer conducting individual research projects at various node sites that contribute to ongoing research programs.

Coordination with EERC's Diversity Strategies with Partners Utilize IT Collaboration Infrastructure



(Photos courtesy of NEES Consortium, Inc.)









FY 2008 EFRI Solicitation Topic (Available ~July 2007) Resilient and Sustainable Infrastructures (RESIN) - Preliminary ideas below)

Research to design, renew, expand, monitor, and control <u>critical</u> <u>interdependent infrastructures</u> to be both resilient and sustainable.

- Infrastructures: Such as energy, water, wastewater, communications, transportation, public health networks, etc.
- Interdependencies: Such as physical, natural resource, cyber, information, geographic, human, and social connections.
- <u>Resiliency</u>: Ability to recover from shorter term events.
- <u>Sustainability</u>: Long-term reliability through renewable energy and materials and reduced impact on natural systems.





National Science Foundation

http://www.nsf.gov

